International Journal of Mechanical Engineering

# IMPLEMENTATION OF AI METHODOLOGIES FOR AUTOMATED EMERGENCY VEHICAL AND TRAFFIC SIGNAL

Dr. Guddi Singh

Department of Computer Science Kalinga University, Naya Raipur, Chhattisgarh, India

#### ABSTRACT

Gridlock is perhaps main issues include city quickly becoming because appropriate to expanded populace and urbanization rates. As an outcome stress arising because appropriate to air and clamor contamination and fuel utilization make city life more troublesome. Essential traffic signals work through one appropriate to two straightforward systems one is pre-laid out timing plans that direct green red cycles while other is asphalt circle locators which can tell when vehicle is hanging tight inasmuch as green. With weighty traffic include different headings and variable change these components are excessively crude inasmuch as metropolitan urban communities. Traffic signals are very much like cell phones or any gadgets which need towards develop. Nowadays we have cameras and remote ability appropriate to recognizing number appropriate to vehicles that are passing and when they're passing. Whenever we have accumulated this data live from traffic stream issue simply turns into major numerical problem where we're only searching inasmuch as ideal green-red circulation and like any streamlining issue response is naturally straightforward, let counterfeit knowledge towards dominate. Traffic signals assume such significant part include rush hour gridlock executives towards control traffic out and about. Circumstance at traffic signal region is deteriorating particularly include occasion appropriate to crisis cases. During gridlock, it is hard inasmuch as crisis vehicle towards go across street which includes numerous intersections. This circumstance prompts dangerous circumstances which might cause mishap. An Automatic Traffic Signal Controller inasmuch as Emergency Vehicle is planned and created towards help crisis vehicle going across street at traffic signal intersection during crisis circumstance. This undertaking utilized Peripheral Interface Controller (PIC) towards program need based traffic signal regulator inasmuch as crisis vehicle. During crisis cases, crisis vehicle like rescue vehicle can set off traffic signal sign towards change from red towards green towards make freedom inasmuch as its way naturally. Utilizing Radio Frequency (RF) traffic signal activity will turn around towards typical when rescue vehicle wraps up going across street. Result showed plan is able towards reaction inside scope appropriate to 55 meters. This project was effectively planned, carried out and tried.

KEY WORDS: Gridlock, traffic, vehicle, traffic signal, crisis vehicle, gadgets.

#### INTRODUCTION

With tremendous expansion include populace, traffic clog is becoming featuring issue appropriate to today 'sera. Blockage on Pakistan streets are never been genuine more awful, and with increasing traffic mishaps our streets are life danger appropriate to regular daily practice. Also absence appropriate to traffic sense also, not following traffic rules are continuously helping individuals towards get into close towards death trouble(Cohen 2014). We squander part appropriate to time sitting include our vehicles and blaring inasmuch as large number appropriate to significant hours daily. This danger is increasing consistently thus issue will be more regrettable include future; our cutting edge will be gasping for whiff appropriate to natural air.

Copyrights @Kalahari Journals

Gridlocks are consequence appropriate to rivalry inasmuch as scant and profoundly important asset. Living in21stera appropriate to Driverless vehicles we actually race inasmuch as essential requirement inasmuch as up degree inasmuch as controlled traffics system. Traffic clog are controlled successfully by means appropriate to traffic lights, it's solid way towards control intersection appropriate to regular traffic world. Hence include this paper we are essentially centering on traffic light seeing live traffic information and via help appropriate to AI proposing an answer on runtime.

At present there are 3200 car fabricating plants include our nation Pakistan, with speculation appropriate to 92billion they produce 1.8 million cruisers and 200,000 vehicles yearly (Triana et al. 2013). Thus precautions are should have been made inasmuch as getting future also, making life less tricky. We live include universe appropriate to innovation encompassing by cutting edge installed sensors inasmuch as example, radar and sonar, cell phones, cameras, traffic control frameworks and so forth. We simply have towards arrange and give them cerebrum (AI) (Surden and Williams 2016).

The critical part towards this arrangement will be proposing traffic light which can see heavy traffic region and feature timetable appropriate to which path at what time is occupied and causing congestion issue .Next step will break down that information and see sensible and negligible timetable on which insight can be performed. Subsequent towards getting proper clog plan we can make traffic signals impart. This communication can assist with lessening clog. Envision an include middle between appropriate to intersection roadway where traffic is coming out and out from 4 streets. So we will perform assignments appropriate to proposing traffic signal which can act as indicated by given information and change themselves towards show red yellow green lights towards diminish blockage.

# LITERATURE REVIEW

With expansion include populace, metropolitan life is getting occupied step by step which came about colossally expansion include engine vehicles, gridlock is becoming featuring issue appropriate to present era(Carley and Christie 2017). Traffic lights should be most helpful technique inasmuch as overseeing traffic includes furious intersection. Include any case, we can see that these signs not performing and taking care appropriate to traffic really when specific path has got more traffic than different paths. This will result few paths more crowdie then others. towards conquer this issue we can utilize savvy traffic signals rather than ordinary traffic signals. Probably least demanding method inasmuch as making traffic signs can distribute unmistakable ways towards different vehicles include light appropriate to their weight, similar towards transports, trucks, etc include one way, vehicles include single way and like this traffic blockage can be settled by isolating traffic as needs be. include this technique, hope towards measure traffic by remembering amount appropriate to vehicles inasmuch as each path and their weight, by then wander them similarly (Soh, et al. 2010).

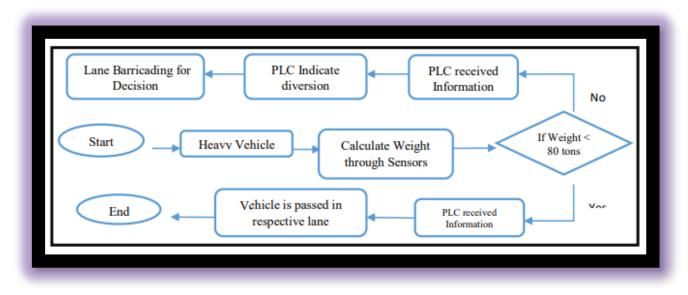


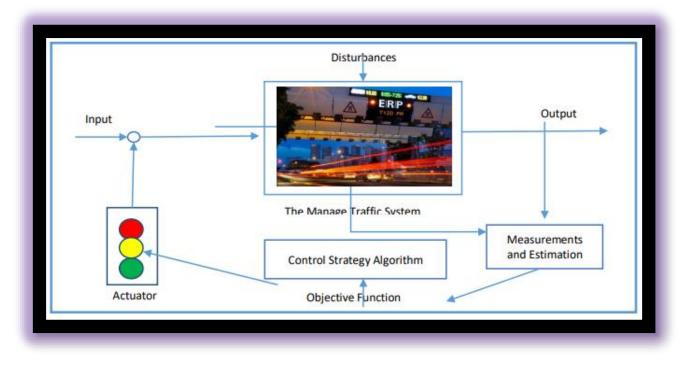
Fig. 1: Flow chart for diversion of vehicles based on weight

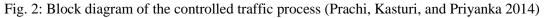
Copyrights @Kalahari Journals

Vol.7 No.5 (May, 2022)

International Journal of Mechanical Engineering 1226 The center target appropriate to planning Artificial Insight traffic regulators is that traffic regulators have capacities towards adjust towards ongoing information from sensors towards perform consistent improvements on sign timing plan inasmuch as crossing points include an organization towards limit gridlocks, which is main pressing concern include traffic streams control these days, at intersections (Srivastava et al. 2012).For this technique inasmuch as decreasing weighty traffic and clog from street we are utilizing smart traffic redirection framework. This would work on weight estimating by utilizing sensors whose output will be get towards traffic signal PLC, which will control traffic redirection. Progression appropriate to cycles is displayed include (Fig. 1). This strategy will assist with lessening clog on streets and would help include adjusting towards setbacks as significant vehicles and light vehicles will be include different ways. Resultantly, response inasmuch as much fundamental issue appropriate to movement blockage and deadly setbacks is possible using this framework. Cities with bigger populace have wide range appropriate to issues towards handle; Traffic control is among theone appropriate to most serious issue appropriate to all. "The United Nations guessed that portion appropriate to total populace would live include metropolitan zones toward finish appropriate to 2008" (Bloom, Canning, and Fink 2008).

These days, assumptions say that by 2050 concerning 64% appropriate to creating scene and 86% appropriate to created world will be urbanized. Using huge information inasmuch as traffic signal can be helpful towards further develop traffic stream include an intersection. (Fig. 2) shows how versatile metropolitan traffic signal framework works.





To lessen traffic intersection dangers is if brilliant traffic signal deals with transmissions lights utilizing remote correspondence medium and chooses closest way with least clog. All that towards diminish time taken by salvage vehicle towards pass patient on towards specialist's office include ideal time. Remote correspondence structures have been used towards send and get data between terminals. We can utilize GSM (Worldwide System inasmuch as Mobile Communications) which is exceptionally normal (Munem and Croock 2016). This is include light appropriate to straightforwardness and openness around covered zone notwithstanding steadfastness. Information base is used towards store information and furthermore conveying different reports as requested by administrator. include proposed framework, ambulances are noticed, followed and directed by executed computations at server community. Besides, this computation picks best way inasmuch as an ambulances depending upon swarmed sensor readings chosen roads towards offer most restricted and safe way towards deal with pass patient on towards crisis office. Investigated framework contains two essential parts, which are server focus and emergency vehicle. Action appropriate to server focus is explained, while emergency

Copyrights @Kalahari Journals

# International Journal of Mechanical Engineering

Vol.7 No.5 (May, 2022)

1227

vehicle consolidates hardware contraption. It uses microcontroller appropriate to Arduino added towards GPS (Global Situating System) and GSM (Global System inasmuch as Versatile Communications) safeguards. GPS (Global Situating System) safeguard is used towards get present area appropriate to rescue vehicle, while GSM (Global System inasmuch as Versatile Communications) safeguard is utilized towards trade GPS (Global Positioning System) readings server community inasmuch as planning and decision. Different programming circumstances have been utilized and online data set is gathered.

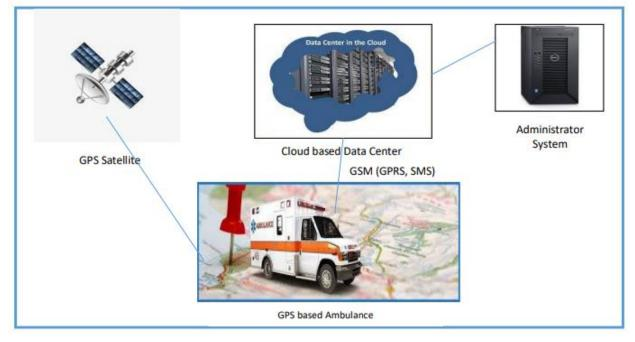


Fig. 3: Framework for ambulance or emergency traffic flow

# 3. Challenges

Following are few difficulties looked around here (Mohanty, Choppali, and Kougianos 2016):

# 3.1 Emergency Vehicle Stuck include Jam

At specific streets, regardless appropriate to whether there is no traffic due towards wrong arrangement at times crisis vehicles like emergency vehicle, fire unit and so on stuck on street. Since traffic signal shows red inasmuch as time being and it shouldn't crisis vehicle needs towards holds on until light turns green. It sounds basic issue since human life is including question here.

An issue was raised how towards recognize pathway appropriate to crisis vehicles. include wake appropriate to distinguishing here pathway how those signs ought towards team up towards one another and give traffic-less course.

# 3.2 Reduce Traffic Data on 4 Way Junction

A 4 ways intersection is where traffic is approaching and active from every one appropriate to ways. It was challenging towards plan course and grasp usefulness inasmuch as it. Number appropriate to Sensors will associate with accomplish information from 4-way? How will focal server map recipe towards accomplish dependable answer inasmuch as 4-way intersection?

# **3.3 Central Server Location**

Each traffic lights are associated with sensors, who sends data towards focal server. Issue happen towards choose should there be just single monster server arranged on any one area or there ought towards be servers arranged region wise.

Copyrights @Kalahari Journals

#### 3.4 Human Free Smart Traffic System

Framework that handles traffic include light appropriate to AI procedure

or on other hand there ought towards be human inasmuch as watching out inasmuch as it.

- Manager
- Framework
- GPS based Ambulance
- GPS Satellite
- Cloud based Data Center
- GSM (GPRS, SMS)
- Brilliant Traffic Light System... 641

#### 4. Artificial intelligence based Traffic Control System

Artificial intelligence based traffic signal framework is towards lessen weighty traffic and clog out and about by utilizing genuine time traffic information towards give ideal green red distribution(Bacon et al. 2011).

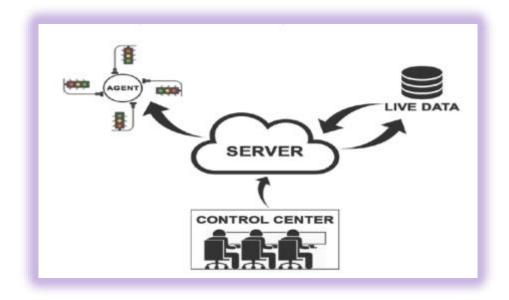


Fig. 4 shows structure appropriate to proposed framework

# Model which comprises appropriate to four components:

- Live Data
- Computational Server
- Crossing point Control Agent and
- Control Center

# 4.1 Live Data

It is wellspring appropriate to continuous traffic information which is addressing ongoing traffic circumstance nearby. There are many sources and strategies proposed by analysts from where we can get this information like putting sensors and cameras at intersections towards catch traffic stream and applying calculation towards acquire power appropriate to traffic yet this large number appropriate to approaches are so much financially savvy and complex towards implement(Castillo et al. 2015). Likewise precision appropriate to this information is most significant element appropriate to our proposed solution .Google Maps APIs is simple and dependable source from where we can drive traffic power inasmuch as our ideal distribution (Fairfield and Urmson 2011).Travel time include current and future traffic is presently accessible through Distance Matrix and Directions APIs appropriate to Google Maps which is mentioned by server after each edge time. This limit time is configurable inasmuch as all intents and purposes conversely relative towards network communication cost.

Copyrights @Kalahari Journals

International Journal of Mechanical Engineering

Vol.7 No.5 (May, 2022)

#### **4.2 Computational Server**

This is element appropriate to our system with all uncompromising figuring and correspondence towards accomplish ideal outcome. It plays two significant parts.

# 4.2.1 Compute Traffic Intensity

To figure traffic force as far as speed at each crossing point we need towards have travel time appropriate to all downstream appropriate to crossing point.

*travel time* = t = [td1, 2, ..., tdn] eq. (i)

When we get these time from live information source we then can compute speed of every downstream and addressing it as power appropriate to crossing point.

 $dd = distance \ of \ a \ downstream$ 

speed = sd = dd td eq. (ii)

 $intensity = id = 1 \ sd \ eq.$  (iii)

intensity = i = [id1, 2, ..., idn] eq. (iv)

The lower speed is higher force appropriate to downstream, that is reason we take proportional appropriate to speed. These multitudes appropriate to forces are then put away include nearby information base appropriate to server inasmuch as chiefly two reasons. One is towards envision traffic stream as inasmuch as time. Other reason is towards ascertain variety with past information. If variety is more than limit esteem then we ought towards proceed with interaction and compute optimal circulation include any case we disregard change and permit specialist towards continue with ongoing conveyance.

#### **4.2.2 Optimal Distribution**

For ideal dissemination, work out green red timings that is more noteworthy power is higher level appropriate to accessible time it needs.

available time = at = l - sn eq(v)

Where.

L = conveyance time limit

S = changing time from green towards red

n = no. appropriate to downstream at convergence

Presently ascertain level appropriate to each downstream power and allot availabletime as inasmuch as it.

total intensity =  $it = id1 + id2 + \dots + idn eq(vi)$ % of downstream = %  $d = id1 + id2 + \cdots + idn$  it eq. (vii) Optimal distribution =  $0 = [at \times (d1 + d2 + \dots + )] eq. (viii)$ 

# **4.3 Intersection Control Agent**

These are product specialists set at each crossing point towards control their traffic signals adroitly by getting ideal green red circulation from server at point when there is tremendous change include rush hour gridlock stream (Mishra et al. 2018).

Being specialist it has:

- Cameras covering all downstream appropriate to an convergence towards screen it by control focus.
- Memory towards record dispersions so it can stay away from one point disappointment appropriate to our framework. By applying an calculation appropriate to AI we can separate traffic design from past information and follow up on it. Decision appropriate to calculation isn't include extent appropriate to this proposed arrangement.
- Actuators looking like traffic signals by which it controls traffic stream. towards get worldwide ideal • arrangement that is smooth traffic stream appropriate to region having various crossing points we

Copyrights @Kalahari Journals International Journal of Mechanical Engineering 1230

Vol.7 No.5 (May, 2022)

utilize downstream appropriate to each and every convergence so they could work include cooperatively way (Kowshik, et al., 2011).

#### 4.4 Control Center

To give somewhat human help towards framework we have control focuses at each distance covering few crossing points. Their responsibility is towards consistently screen framework by seeing from specialist's eyes(cameras) and cook crisis cases by creating sign inasmuch as server which then answer specialist by sending dissemination having need inasmuch as crisis downstream.

# **RESULT AND DISCUSSION**

Beforehand, not many methods are utilized towards diminishes traffic defer related; which incorporates enormous information examination, counting traffic force by utilizing picture handling further clarifications are: One appropriate to most normal strategies is including vehicles include path with bigger number appropriate to amount appropriate to vehicles will be given most extreme time towards pass while lower number appropriate to amount appropriate to vehicles will be given least intersection time. include past paper creator recommend utilizing picture handling include which camera is answerable inasmuch as information gathering from live traffic where it catch each and every vehicle and pas this information towards calculation where this information is assessed and as result traffic force appropriate to path is yield. This equivalent process is inasmuch as other three bearings too. What's more, with most extreme number appropriate to force path is given greatest chance towards go through sign and bad habit versa. This is up towards this point decent strategy towards lessen traffic stream yet main pressing concern with this procedure are; it must need towards do picture handling every minute appropriate to every day which is time taking methodology, and may create setback inasmuch as giving result. Picture handling likewise relies on environment conditions. light variable might cause outcome esteem.

There could be no appropriate portrayed answer inasmuch as crisis or basic situations. In this paper we have proposed arrangement with different procedure inasmuch as example we utilize live information towards ascertain traffic power appropriate to path, this is conceivable by Google traffic include which we take two combination and imprint them as one as source and another as objective through which we have live traffic force appropriate to path. Correspondingly this is utilized inasmuch as each appropriate to four downstream traffic. Furthermore, with higher force have greatest breathing easy. Cameras are utilized towards screen any crisis issues which are control by human include control community. We tried this arrangement by reproducing genuine traffic climate appropriate to Disco Bakery Intersection include Karachi utilizing Any Logic Simulation Modeling Software

Tool (Macal and North 2010). During busy time appropriate to 6 p.m. weighty traffic saw from all headings with exception appropriate to North which has typical stream. By appointing our proposed model appropriation towards framework we fruitful to:

- Diminish quantity appropriate to vehicles include determined time stretch by 55%.
- Speed up vehicles include framework by 55%.
- Decline number appropriate to stops vehicle needed towards make while include framework by 29%.
- Decline normal time vehicle needed towards spend include framework by 65%.
- Decline normal holding up season appropriate to vehicles towards pass crossing point by 38%.

# CONCLUSION

Our strategy is proposing an answer inasmuch as diminish down clog on streets and will likewise care inasmuch as towards diminish mishaps. We demonstrated here arrangement appropriate to everyday traffic furthermore, deadly mishaps. Subsequently above proposed hypothesis will make our streets more secure spot towards travel. Include future, finders can be put include crisis vehicles so our traffic light can without much appropriate to stretch recognize. Control focus can work computerized eliminating all manual assistance.

#### REFERANCES

- Bacon, J., A. I. Bejan, A.R Beresford, D. Evans, R.J Gibbens, and K.Moody. (2011). "Using Real-Time Road Traffic Data to Evaluate Congestion." In Dependable and Historic Computing, 93–117. Springer. Bloom, D.
- ✤ E, D.Canning, and G. Fink. (2008). "Urbanization and the Wealth of Nations." Science 319 (5864). American Association for the Advancement of Science:772–75.
- Carley, M.I, and I. Christie. (2017). Managing Sustainable Development. Routledge. Castillo, E., Zacar\'\ias Grande, A. Calviño, W. Y. Szeto, and H.K Lo. (2015). "A State-of-the-Art Review of the Sensor Location, Flow Observability, Estimation, and Prediction Problems in Traffic Networks." Journal of Sensors 2015.
- Hindawi. Cohen, S.. (2014). Understanding Environmental Policy. Columbia University Press. Light M. (2011) Detection." In Robotics and Automation (ICRA), IEEE International Conference On, 5421– 26
- Harrison, C., B. Eckman, R. Hamilton, P. Hartswick, J.Kalagnanam, J.Paraszczak, and P.Williams. (2010). "Foundations for Smarter Cities." IBM Journal of Research and Development 54 (4). IBM:1– 16.
- ✤ Kowshik, H., D. Caveney, and P R Kumar. (2011). "Provable Systemwide Safety in Intelligent Intersections." IEEE Transactions on Vehicular Technology 60 (3). IEEE:804–18.
- Macal, C.M, and Mi. J North. (2010). "Tutorial on Agent-Based Modelling and Simulation." Journal of Simulation 4 (3). Taylor & Francis:151–62.
- Mishra, S., D. Bhattacharya, A. Gupta, and V.R.Singh. (2018). "Adaptive Traffic Light Cycle Time Controller Using Microcontrollers And Crowdsource Data Of Google Apis For Developing Countries." ISPRS Annals of Photogrammetry, Remote Sensing & Spatial Information Sciences 4.
- Mohanty, S. P, U. Choppali, and E.Kougianos. (2016). "Everything You Wanted to Know about Smart Cities: The Internet of Things Is the Backbone." IEEE Consumer Electronics Magazine 5 (3). IEEE:60– 70.
- Munem, A., S. Abdul, and M. S. Croock. (2016). "Smart Traffic Light Control System for Emergency Ambulance." International Journal of Advanced Research in Computer Engineering & Technology (IJARCET) Volume 5.
- Neirotti, P., A. De Marco, A. C. Cagliano, G.Mangano, and F. Scorrano. (2014). "Current Trends in Smart City Initiatives: Some Stylised Facts." Cities 38. Elsevier: 25–36.
- Prachi, B., D. Kasturi, and C. Priyanka. (2014). "Intelligent Accident-Detection and Ambulance-Rescue System." PULSE 450 (16):2
- ✤ . Soh, A., L. Che, G. Rhung, and H. Md Sarkan. (2010). "MATLAB Simulation of Fuzzy Traffic Controller for Multilane Isolated Intersection." International Journal on Computer Science and Engineering 2 (4): 924–33.
- Singh G., Singh J. et al (2017)," Algorithm for Effective Movement of Emergency Vehicles from Traffic Control Signal". International Journal of Engineering Research Application (IJERA), Vol. (7), Issue 04, pp.9-13.
- Singh G. Singh J. et al (2017)" Movement of Emergency Vehicles Using Shortest Path Simulation Method", International Journal of Computer Science and Mobile Computing (IJCSMC), Vol (6), Issue 07, pp.160-165.
- Srivastava, M. D., S. S. Prerna, S. Sharma, and U.Tyagi. (2012). "Smart Traffic Control System Using PLC and SCADA." International Journal of Innovative Research in Science, Engineering and Technology 1 (2):169–72.
- Surden, H and M.-A. Williams. (2016) "Technological Opacity, Predictability, and Self-Driving Cars." Cardozo L. Rev. 38. Hein Online:121.
- Triana, E. S., A. O'Donnell, J. Afzal, S. Enriquez, G. Dezfuli, B. Larsen, and E. Strukova. (2014). Resilience in Sindh, Pakistan: Addressing Sustainable Development priorities.
- Singh G., Singh J. et al (2013)," Automatic movement of fire brigade to emergency spot An Intelligent Transport System", Dept. Of Computer Science, International Journal of Engineering Inventions (IJEI), and vol (03), Issue 3, pp. 51-55.

Singh G., Singh J. et al (2014)," Automatic Movement of Emergency Vehicles to Accident Spot-(EVMS)", Dept. Of Computer Science, International Journal of Computer Science & Technology (IJCST), vol. (5), Issue-01, pp.97-100